

October 24, 2022 Stallings Government Center 321 Stallings Road Stallings, NC 28104 704-821-8557 www.stallingsnc.org

## Town Council Agenda

	Time	Item	Presenter	Action Requested/Next Step
	7:00 p.m.	Invocation	Wyatt Dunn,	NA
		Pledge of Allegiance	Mayor	
		Call the Meeting to Order		
	7:05 p.m.	Public Comment	Wyatt Dunn,	NA
			Mayor	
1.	7:15 p.m.	Consent Agenda	Wyatt Dunn,	Approve/Deny Consent
		A. ARPA - Grant Project Ordinance	Mayor	Agenda
		Amendment		
		B. Police Department K9 Program Update		
2.	7:15 p.m.	Agenda Approval	Wyatt Dunn,	Approve agenda as written.
			Mayor	(ADD, IF APPLICABLE: with changes as described by Mayor Dunn)
3.	7:17 p.m.	Annexation 55 – Lawyers Road – Epcon	Wyatt Dunn,	Approve/Deny ordinance
	-	A. Public Hearing	Mayor	
		(1) Open Public Hearing		
		(2) Public Comment		
		(3) Close Public Hearing		
	7 20	B. Ordinance to Extend Corporate Limits		
4.	7:30 p.m.	RZ22.05.01 – Epcon	Max Hsiang,	Approve/Deny:
		A. Open Public Hearing B. Information from Staff/Applicant	Planning	(1) Rezoning
		C. Public Comments	Director	(2) Statement of
		D. Close Public Hearing		Consistency and
		E. Council Vote		Reasonableness
5.	8:15 p.m.	TX22.08.01 – Impervious Surface, Article 9.2	Max Hsiang,	Approve/Deny:
		A. Open Public Hearing	Planning	(1) Text Amendment
		B. Information from Staff/Applicant C. Public Comments	Director	(2) Statement of
		D. Close Public Hearing		Consistency and
		E. Council Vote		Reasonableness
6.	8:30 p.m.	CZ22.08.01 – East Coast Granite	Max Hsiang,	Approve/Deny:
		A. Open Public Hearing	Planning	(1) Conditional Zoning
		B. Information from Staff/Applicant	Director	(2) Statement of
		C. Public Comments D. Close Public Hearing		Consistency and
		E. Council Vote		Reasonableness

7.	9:00 p.m.	Fee Schedule AmendmentA.Open Public HearingB.Information from StaffC.Public CommentsD.Close Public HearingE.Council Vote	Patrick Blaszyk, Planning Technician	Approve/Deny amendment
8.	9:05 p.m.	Adjournment	Wyatt Dunn, Mayor	Motion to adjourn



AMENDED Grant Project Ordinance for the Town of Stallings American Rescue Plan Act of 2021: Coronavirus State and Local Fiscal Recovery Funds – October 2022

**BE IT ORDAINED** by the Town Council of the Town of Stallings, North Carolina that, pursuant to Section 13.2 of Chapter 159 of the General Statutes of North Carolina, the following grant project ordinance is hereby adopted:

**Section 1:** This ordinance is to establish a budget for a project to be funded by the Coronavirus State and Local Fiscal Recovery Funds of H.R. 1319 American Rescue Plan Act of 2021 (ARP/CSLFRF). The Town of Stallings (Town) has received the first tranche in the amount of \$2,572,685.12 of CSLFRF funds. The total allocation is \$5,145,370.24, with the remainder to be distributed to the Town within 12 months. These funds may be used for the following categories of expenditures, to the extent authorized by state law.

- 1. Support public health expenditures, by funding COVID-19 mitigation efforts, medical expenses, behavioral healthcare, and certain public health and safety staff;
- 2. Address negative economic impacts caused by the public health emergency, including economic harms to workers, households, small businesses, impacted industries, and the public sector;
- 3. Replace lost public sector revenue, using this funding to provide government services to the extent of the reduction in revenue experienced due to the pandemic;
- 4. Provide premium pay for essential workers, offering additional support to those who have borne and will bear the greatest health risks because of their service in critical infrastructure sectors; and,
- 5. Invest in water, sewer, and broadband infrastructure, making necessary investments to improve access to clean drinking water, support vital wastewater and stormwater infrastructure, and to expand access to broadband internet.

**Section 2:** The Town has elected to take the standard allowance, as authorized by 31 CFR Part 35.6(d)(1) and expend all its ARP/CSLFRF funds for the provision of government services.

**Section 3:** The following amounts are appropriate for the project and authorized for expenditure:

Internal	Project Description	Expenditure	Cost Object	Appropriation
Project		Category		of ARP/CSLFRF
Code		(EC)		Funds
001	Law enforcement services for period of July 1, 2022 through December 31, 2024	6.1	Salaries and Benefits	\$5,145,370.24
	TOTAL			\$5,145,370.24

Section 4: The following revenues are anticipated to be available to complete the project:ARP/CSLFRF Funds:\$5,145,370.24General Fund Transfer:\$ 455,424.43 (FY22-23, Qtr. 1)Total:\$4,689,945.81

**Section 5:** The Finance Officer is hereby directed to maintain sufficient specific detailed accounting records to satisfy the requirements of the grantor agency and the grant agreements, including payroll documentation and effort certifications, in accordance with 2 CFR 200.430 & 2 CFR 200.431 and the Town's Uniform Guidance Allowable Costs and Cost Principles Policy.

**Section 6:** The Finance Officer is hereby directed to report the financial status of the project to the governing board on a quarterly basis.

**Section 7:** Copies of this grant project ordinance shall be furnished to the Budget Officer, the Finance Officer and to the Clerk to Town Council.

**Section 8:** This grant project ordinance expires on December 31, 2026, or when all the ARP/CSLFRF funds have been obligated and expended by the Town, whichever occurs sooner.

Adopted this is the 24<sup>th</sup> day of October, 2022.

Wyatt Dunn, Mayor

Attest:

Erinn Nichols, Town Clerk

Approved as to form:

Melanie Cox, Town Attorney







To: Mayor and Council Via: Alex Sewell, Town Manager From: Dennis Franks, Chief of Police Date: October 19, 2022 RE: Police Department K9 program update

**<u>Purpose</u>**: The purpose of this memo is to update the town council on the progress of expanding the SPD K9 program.

**Background:** In September, the council approved the expansion of the SPD canine program. At the time of this presentation, Southern Police Canine had a dog that had been returned due to the State of Kansas disbanding its Department of Corrections K9 program. SPD personnel went to observe the dog, and it appeared to be a high-quality canine. The vendor later identified aggression issues they were unsure could be corrected. Southern Police Canine did not recommend this dog for purchase. The vendor then told us they would sell us a new dog at a deeply discounted price.

The original cost of implementing a second K9 team was approximately \$16,000. The new cost increased by \$4000 to a total of \$20,000. The cost of the dog increases by \$1260 and the cost of training increases by \$2740. It should be noted the training increase is due to an increase in the length of training with a new dog, versus an already trained dog. Acquiring a new dog gives the SPD at least two additional years of service from the animal.

As originally brought to the council, the SPD is not asking for additional funding but will use the same funding sources. We will utilize asset forfeiture for the additional \$4000. I have spoken with the Finance Department and was advised that the money is available for use, but a budget amendment will need to be completed at a later date.

**<u>Requested Consideration</u>**: Approve the SPD to move forward with the creation of a second K9 Team.



## Ordinance to Extend the Corporate Limits of the Town of Stallings, North Carolina

WHEREAS, the Town Council has been petitioned under N.C.G.S. 160A-31 to annex the area described below; and

**WHEREAS**, the Town Council has by resolution directed the Town Clerk to investigate the sufficiency of the petition; and

WHEREAS, the Town Clerk has certified the sufficiency of the petition and a public hearing on the question of this annexation was held at the Government Center of the Town of Stallings at 7:00 p.m. on October 24, 2022, after due notice by the Enquirer-Journal on October 15, 2022; and

**WHEREAS**, the Town Council finds the petition meetings the requirements of N.C.G.S. 160A-31;

**NOW, THEREFORE, BE IT ORDAINED** be the Town Council of the Town of Stallings, North Carolina that:

Section 1. By virtue of the authority granted by N.C.G.S. 160A-31, the area proposed for voluntary annexation encompasses parcel number 07099176 - Castlebridge Lane is hereby annexed and made part of the Town of Stallings effective immediately:

**Parcel numbers:** 07033003, 07033004, 07033005, 07033008B01 – Lawyers Road; 49.12 acres

BEING the total boundary of four properties described in Deed Book 8304, Page 765, Deed Book 6908, Page 745, and Deed Book 3409, Page 359, Union County Registry and according to a boundary and physical survey by Donald R. McEntire, PLS of Donald McEntire Surveying, dated March 17, 2022, Map 22-1396, and entitled "Boundary Survey for William T. Biggers and Vicki L. Biggers".

LYING AND BEING in Vance and Goose Creek Townships, Union County, North Carolina, and described as follows: BEGINNING at a point in Lawyers Road (SR 1004), said point being the northeastern corner, 235.29 feet North 61 degrees 17 minutes 57 West from a Mag Nail set in the intersection of Lawyers Road (SR 1004) and Hawthorne Drive and running thence South 16 degrees 32 minutes 33 seconds West, 29.86 feet to a pipe, thence South 16 degrees 32 minutes 33 seconds West, 146.08 feet to a rebar, thence South 16 degrees 24 minutes 15 seconds West, 99.93 feet to a rebar, thence South 16 degrees 22 minutes 39 seconds West, 99.92 feet to a rebar, thence South 16 degrees 26 minutes 31 seconds West, 100.13 feet to a rebar, thence South 16 degrees 20 minutes 17 seconds West, 99.85 feet to a rebar, thence South 16 degrees 26 minutes 25 seconds West, 99.88 feet to a rebar, thence South 16 degrees 16 minutes 38 seconds West, 102.30 feet to a pipe, thence South 16 degrees 26 minutes 29 seconds West, 101.79 feet to a pipe, thence North 77 degrees 25 minutes 10 seconds West, 1,010.91 feet to a pipe, thence North 05 degrees 43 minutes 32 seconds West, 582.41 feet to a pipe, thence North 08 degrees 32 minutes 40 seconds West, 134.61 feet to a pipe, thence North 50 degrees 51 minutes 25 seconds West, 564.74 feet to a pipe, thence North 17 degrees 51 minutes 10 seconds West, 263.46 feet to a iron, thence North 17 degrees 56 minutes 51 seconds West, 289.37 feet to a pipe, thence North 80 degrees 38 minutes 17 seconds East, 35.67 feet to a pipe, thence North 80 degrees 38 minutes 17 seconds East, 163.49 feet to a pipe, thence North 80 degrees 38 minutes 17 seconds East, 75.10 feet to a pipe, thence North 82 degrees 08 minutes 42 seconds East, 189.94 feet to a pipe, thence North 08 degrees 49 minutes 33 seconds West, 382.06 feet to rebar set, thence North 08 degrees 49 minutes 33 seconds West, 77.43 feet to a Mag Nail in the center of Lawyers Road (SR 1004), thence with the centerline of Lawyers Road the following fifteen (15) courses and distances: (1) South 48 degrees 43 minutes 29 seconds East, 123.01 to a point, (2) South 49 degrees 17 minutes 06 seconds East, 86.58 to a point, (3) South 49 degrees 50 minutes 58 seconds East, 186.66 to a point, (4) South 50 degrees 21 minutes 29 seconds East, 114.59 to a point, (5) South 49 degrees 57 minutes 26 seconds East, 121.14 to a point, (6) South 49 degrees 25 minutes 31 seconds East, 127.20 to a point, (7) South 47 degrees 03 minutes 49 seconds East, 68.59 to a point, (8) South 44 degrees 25 minutes 37 seconds East, 63.94 to a point, (9) South 42 degrees 47 minutes 53 seconds East, 59.08 to a point, (10) South 40 degrees 53 minutes 44 seconds East, 50.49 to a point, (11) South 38 degrees 10 minutes 26 seconds East, 99.99 to a point, (12) South 37 degrees 00 minutes 26 seconds East, 60.00 to a point, (13) South 36 degrees 00 minutes 26 seconds East, 393.71 to a point, (14) a curve with a radius of 1,040.00 feet, an arc length of 398.70 feet, and a chord South 46 degrees 59 minutes 24 seconds East with a distance of 396.26 feet, (15) South 57 degrees 58 minutes 21 seconds East, 194.96 to a point, thence South 10 degrees 26 minutes 13 seconds East, 11.95 feet to the place of the BEGINNING, containing 49.12 acres, more or less.

Section 2. Immediately, the above described territory and its citizens and property shall be subject to all debts, laws, and ordinances and regulations in force in the Town of Stallings and shall be entitled to the same privileges and

benefits as other parts of the Town of Stallings. Said territory shall be subject to municipal taxes according to N.C.G.S. 160A-58.10.

Section 3. The Mayor of the Town of Stallings shall cause to be recorded in the office of the Register of Deeds Union County, and in the office of the Secretary of State at Raleigh, North Carolina, as accurate map of the annexed territory, described in Section 1 above, together with a duly certified copy of this ordinance. Such a map shall also be delivered to the Union County Board of Elections, as required by N.C.G.S 163-288.1.

Adopted this the 24<sup>th</sup> day of October, 2022.

Attest:

Wyatt Dunn, Mayor

Erinn E. Nichols, Town Clerk

Approved as to form:

Cox Law Firm, PLLC

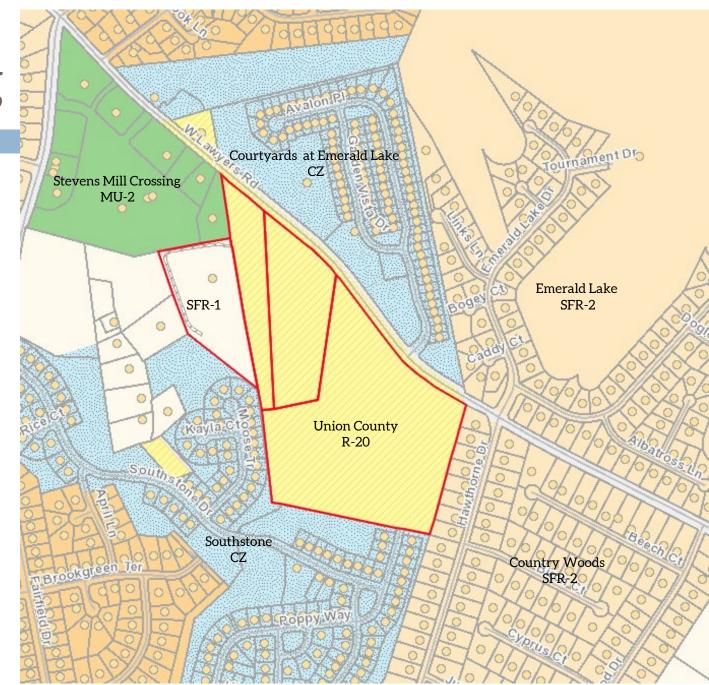


# RZ22.05.01

General Rezoning to Multi-Family Transitional (MFT)

# **General Rezoning**

- **Epcon Communities proposes to** rezone 49.12 acres, parcels, 07033004, 07033005, and 07033003 from Union County Zoning Residential R-20 to Stallings Zoning Multi-Family Transitional (MFT) and rezone 07033008B-01 from Single-Family Residential 1 (SFR-1) to MFT.
- Permitted uses changes should be considered. Site plans should not be considered.

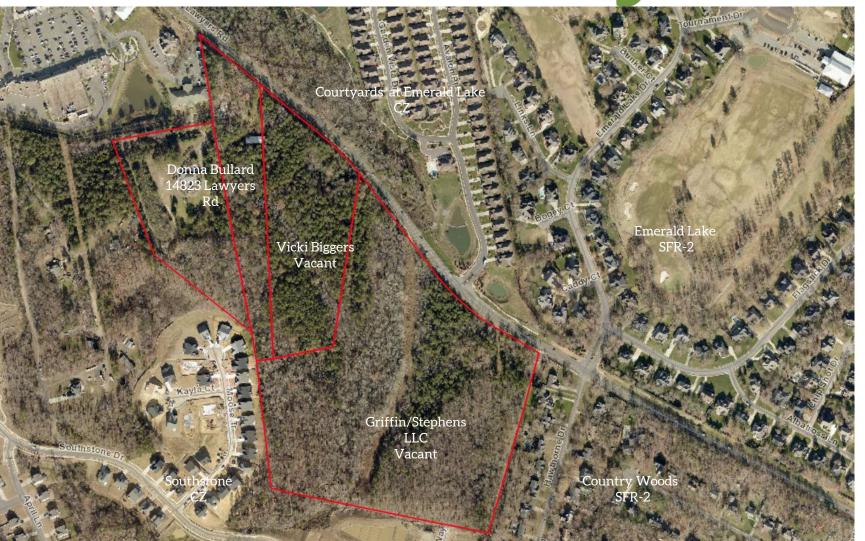


# **Current Conditions**



Parcels 07033005

 and 07033008B-01
 contain a residential
 home and a
 telecommunications
 tower; parcels
 07033004 and
 07033003 are
 vacant.



# Street View





# Lot Dimension Comparison

Dimensional Requirement	Single-Family Residential - 1 (SFR-1)	Multi-Family Transitional (MFT)
Lot Size	20,000 Square Foot Minimum	5,000 Square Foot Minimum
Lot Width	100 Foot Minimum	42 Foot Minimum
Density Limits	<ul> <li>Single-Family Detached: 1.6 units/acre</li> <li>Single-Family Attached: Not Permitted</li> </ul>	<ul> <li>Single Family Detached: 7 units/acre</li> <li>Single-Family Attached: Not Permitted without Conditional Rezoning</li> </ul>
Setbacks	<ul> <li>Front - 40 feet</li> <li>Rear - 40 feet</li> <li>Side - 12 feet</li> <li>Corner Side - 22 feet</li> </ul>	<ul> <li>Front - 12 feet</li> <li>Rear - 4 feet</li> <li>Side - 4 feet</li> <li>Corner Side - 8 feet</li> </ul>
Buffers	Type A – Average 40' Buffer with 90 % opacity	Type A – Average 40' Buffer with 90 % opacity
Open Space	25% Required, 12.5% improved	15% Required, 7.5% improved

# Land Use & Adopted Policies



## Land Use Plan:

• The Land Use Plan shows the properties as a Walkable Activity Center (WAC) and Single-Family Neighborhood (SFN).

## **Primary Land Uses:**

## • SFN

• Single-Family Detached Home

• WAC

• Sit Down Restaurant, Retail, Professional Office, Live/work/shop units, Townhome, Apartment

## Secondary Land Uses:

• SFN

• Community Park, Community Center, Recreational Facility

• WAC

• Farmers Market, Church

## Small Area Plan:

• None for this area

TIA/Stormwater

• Not evaluated until formal site plan submittal. No site plans have been officially submitted; this is a general rezoning.

## **Consistency:**

• MFT is consistent with the Future Land Use

## Future Land Use Map:



DOT (NCDOT ROW)

# Greenway Master Plan

- Article 21.3
  - All proposed developments within the Town shall provide the improvements identified in the Stallings Parks, Recreation and Greenway Master Plan when those improvements are located on property involved with the proposed development.



TRAIL TYPE(S): Typical Greenway

APPROXIAMTE DISTANCE: 2,029 ft.


**ESTIMATE OF PROBABLE COST:** \$355,075 - \$577,975

Trail N3 extends from N2 to Lawyers Road. This multi-use path connects Trail N2 directly to Lawyers road through two undeveloped properties. Trail implementation should occur as a UDO development requirement.





the typical greenway



# Meetings



Community Meeting: 9/7/22



 Notices were sent out 500' of rezoning Planning Board: 9/20/22

• All information posted on our website

Town Council Hearing: 10/24/22

- Notices were sent out 500' of rezoning
- Newspaper ad notices sent

# Staff Recommendations



- □ Staff recommends approval of RZ22.05.01.
  - Multi-Family Transitional (MFT) zoning for this area is consistent with the Single-Family Neighborhood (SFN) Future Land Use category in the Comprehensive Land Use Plan. Walkable Activity Center (WAC) does not identify this area for single-family use, but it does identify the area for higher density, and MFT is higherdensity zoning and is mostly consistent.

# Vote and Statement of Consistency & Reasonableness



- Step 1.
  - Motion for <u>Approval/Denial</u> for RZ22.05.01.
- ✤ Step 2.
  - With a statement of consistency that the proposal is <u>Consistent/Inconsistent</u> and <u>reasonable/not</u> <u>reasonable</u> with the Comprehensive Land Use Plan.
- Step 3. Reasoning.
  - Staff suggested reasoning:
    - MFT zoning for this area is consistent with the Single-Family Neighborhood (SFN) Future Land Use category in the Comprehensive Land Use Plan. Walkable Activity Center (WAC) does not identify this area for single-family use. Still, it does identify the area for higherdensity uses like townhomes/apartments, and MFT is higher-density single-family zoning and more **beneficial/not beneficial** for the community and the current goals of the Town.



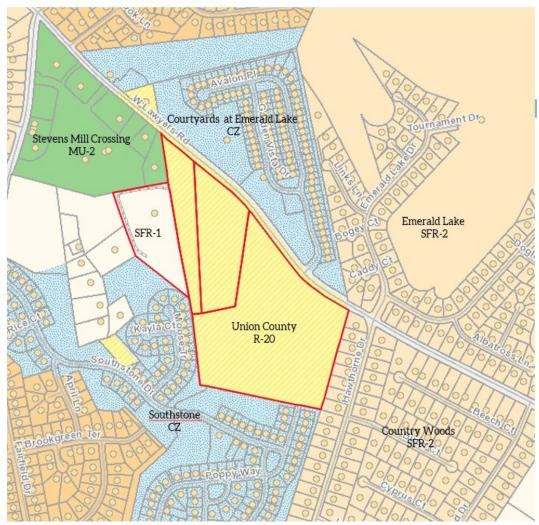
To:	Town Council
From:	Max Hsiang, Planning Director
Date:	10/24/22
Re:	RZ22.05.01 - Epcon General Rezoning

### ✤ Request:

Epcon Communities proposes a General Rezoning for 49.12 acres, parcels 07033004, 07033005, and 07033003 from Union County Zoning Residential R-20 to Stallings Zoning Multi-Family Transitional (MFT) and rezone 07033008B-01 from Single-Family Residential 1 (SFR-1) to MFT.

Union County Residential R-20 zoning is comparable to the Stallings Single-Family SFR-1 zoning.

Parcels 07033004, 07033005, and 07033003 are scheduled to go before the Town Council for Annexation on October 24, 2022, before this general rezoning. If Council chooses not to approve the annexation, we can only rezone parcel 07033008B-01 if Council so desires. Parcels 07033005 and 07033008B-01 contain a residential home and a telecommunications tower; parcels 07033004 and 07033003 are vacant.



Town of Stallings • Telephone 704-821-8557 • Fax 704-821-6841 • www.stallingsnc.org

#### Lot Dimensions/Requirements Comparison:

Dimensional Requirements	SFR-1	MFT
Lot Size	20,000 SF Minimum	5,000 SF Minimum
Lot Width	100' Minimum	42' Minimum
Density	1.6 units/acre – Detached	16 units/acre - Detached
	Only	
Setbacks	Front -40'	Front – 12'
	Rear – 40'	Rear – 4'
	Side - 12'	Side – 4'
	Corner Side – 22'	Corner side – 4'
Buffers	Type A – Average 40' Buffer	Type A – Average 40' Buffer
	with 90 % opacity	with 90 % opacity
Open Space	25%, 12.5% Improved	15%, 7.5 % Improved

#### Future Land Use Plan:

The Land Use Plan shows the properties as a Walkable Activity Center (WAC) and Single-Family Neighborhood (SFN).

Primary Land Uses:

- SFN
  - Single-Family Detached Home
- WAC
  - Sit Down Restaurant
  - Community-serving Retail
  - Professional Office
  - Live/work/shop units
  - Townhome
  - Condominium
  - Apartment
  - Public Plaza

Secondary Land Uses:

- SFN
  - Community Park
  - Community Center
  - Recreational Facility
  - Natural Areas
- WAC
  - Farmers Market
  - Church
- Small Area Plan:

None available.



## Greenway Master Plan:

The Greenway Master Plan shows this area's typical greenway (12'-14' multi-use asphalt path).

Article 21.3: All proposed developments within the Town shall provide the improvements identified in the Stallings Parks, Recreation, and Greenway Master Plan when those improvements are located on the property involved with the proposed development.



## Staff Recommendation/Consistency:

Staff recommends approval of RZ22.05.01.

Multi-Family Transitional (MFT) zoning for this area is consistent with the Single-Family Neighborhood (SFN) Future Land Use category in the Comprehensive Land Use Plan. Walkable Activity Center (WAC) does not identify this area for single-family use. Still, it identifies the location for higher density, and MFT is primarily consistent with higher-density zoning.



# Stallings

315 Stallings Road • Stallings, North Carolina 28104

## **Zoning Map Amendment/Rezoning Application**

Application # (S	Staff):
------------------	---------

Date Filed: \_\_\_\_\_ Hearing Date: \_\_\_\_\_ Planning Board Date: \_\_\_\_\_

Town Council/Final Decision Date:

Zoning Map Amendment - Conventional	
Less than 2 acres	\$150.00
2-10 acres	\$300.00
Greater than 10 acres	\$900.00
Zoning Map Amendment - Conditional Zoning	
Less than 2 acres	\$300.00
2-10 acres	\$600.00
Greater than 10 acres	\$1200.00
Conditional Use Permit Request	\$300.00
Zoning Text Amendment - UDO	\$500.00

## To the Planning Board and Town Council of Stallings, NC:

I (we) the undersigned do hereby respectfully make application and request the Planning Board and Town Council to amend the zoning map of the Town of Stallings: In support of this application, the following facts are shown:

Current Zoning (Circle One)	SFR-1       SFR-2       SFR-3       MU-1       MU-2       MFT       AG       TC         CIV       C-74       CP-485       VSR       IND       R-20       R-20
Proposed Zoning (Circle One)	SFR-1 SFR-2 SFR-3 MU-1 MU-2 MFT AG TC CIV C-74 CP-485 VSR IND
Conditional District ( Zoning?	Yes No

**Physical Property Address:** Lawyers Road, Matthews NC 28104 **Description of Rezoning:** Epcon Communities proposes to rezone 53 acers on Lawyers Road for a Luxury Active Adult Community consisting of single family detached courtyard homes and townhomes.

Tax Parcel Number( 07033008801 07033005		er):	Total Acreage: 53.59		
Property Owner(s): Jeen Stephens Wren 3331 Cotiliion Ave Charlotte NC 28210			Donna Bullard 14823 Lawyers Rd Matthews NC 28104		
Owner's Address: Anne Stephens Morrison Simpson 491 Grouse Moor Dr. Sugar Mountain NC 28604		son Simpson	Bill Biggers and Vicki Bigger 79 Woodfin Pi Suite 211 Asheville NC 28801	Robert Lane Griffin Jr. 1522 East Fourth St. Charlotte NC 28204	
City:	Sta	ite:		Zip:	
Contact Phone Number :			Property Owner Email Address:		
Applicant Name if different than owner:		owner:	Applicant's Ad	dress:	
Epcon Communities		11020 David Taylor Drive Suite 105 Charlotte NC 28262			
Applicant Email Address : jshamp@epconcommunities.com			Applicant's Ph		
jsnamp@epcon	communities.com		704-57	4-2226	

#### MAP REQUIREMENTS

This application shall be accompanied by two (2) maps drawn to scale. Such maps shall be produced at 18' x 24". An electronic version of the map shall also be submitted. The maps shall contain the following information:

- The subject property plus such property as to show the location of the subject property with reference to the nearest street intersection, railroad, stream or other feature identifiable on the ground.
- All properties which abut the property.
- If the property is in a subdivision of record, a map of such portion of the subdivision that would relate to the subject property to the closest street intersection.
- A written metes and bounds description of the property or properties.
- The present and proposed zoning classification of the lot(s) in question.
- The property identification number(s) of the lot(s) in question as issued by the Union County Tax Department.
- Full schematic design/site plan as described in Article 10.10 of the Stallings Unified Development Ordinance (*only if the application is for a conditional district*).

#### MAP AMENDMENT REQUIRMENTS

If a straight rezoning (not a CD) is requested, then please leave the space below blank.

If a Conditional District (CD) is requested, you must list the specific sections of the Unified Development Ordinance from which you seek changes. You may list these on a separate sheet of paper.

• Whenever there is a zoning map amendment, the Town of Stallings is required to notify the owner of said parcel of land as shown on the county tax listing, and the owner of all parcels of land abutting that parcel of land as shown on the county tax listing. The required notice shall be mailed by first class mail at least 10 days but not more than 25 days prior to the date of the public hearing.



## Statement of Consistency and Reasonableness

ZONING AMENDMENT: RZ22.05.01

REQUEST:Epcon Communities requests to rezone 49.12 acres, parcels 07033004,<br/>07033005, and 07033003 from Union County Zoning Residential R-20 to<br/>Stallings Zoning Multi-Family Transitional (MFT) and rezone 07033008B-01<br/>from Single-Family Residential 1 (SFR-1) to MFT.

**WHEREAS**, The Town of Stallings Town Council, hereafter referred to as the "Town Council", adopted the Stallings Comprehensive Land Use Plan on November 27, 2017; and

**WHEREAS**, the Town Council finds it necessary to adopt a new land development ordinance to maintain consistency with the Comprehensive Land Use Plan; and

**WHEREAS**, the Town Council finds it necessary to revise the Unified Development Ordinance to comply with state law found in NCGS § 160D.

WHEREAS, the Town Council finds it necessary to consider the Planning Board's recommendations.

**THEREFORE**, The Town Council hereby votes that the proposed zoning amendment is consistent and reasonable with the Comprehensive Land Use Plan adopted on November 27, 2017 based on the goals and objectives set forth in the document of promoting quality development and consistency with all state-mandated land use regulations established through NCGS § 160D. The Town Council **APPROVES** the proposed amendment and stated that the Town Council finds and determines that the zoning amendment is consistent and reasonable with the key guiding principles, goals, and objectives of the Comprehensive Land Use Plan for the following reasons:

1. MFT zoning for this area is consistent with the Single-Family Neighborhood (SFN) Future Land Use category in the Comprehensive Land Use Plan. Walkable Activity Center (WAC) does not identify this area for single-family use. Still, it does identify the area for higher-density uses like townhomes/apartments, and MFT is higher-density single-family zoning and more beneficial for the community and the current goals of the Town.

**Adopted** this the \_\_\_\_ day of \_\_\_\_\_, 2022.

Attest:

Town Clerk

Mayor



To:Town CouncilFrom:Max Hsiang, Planning DirectorDate:10/24/22Re:TX22.08.01

#### **Request:**

Epcon Communities has submitted a text amendment to amend the Stallings Development Ordinance to replace Article 9, Section 9.2-2(A)(7) to read:

"(7.) The maximum building coverage for the primary structure shall be thirty (30%) percent of the lot area; however, notwithstanding the foregoing, the maximum building coverage for the primary structure shall be fifty (50%) percent of the lot area in subdivisions where occupancy is age-restricted in part to persons over the age of fifty-five (55) years."

Statement from the Developer:

- 1) In order to maintain sound, stable and desirable development within the planning jurisdiction of the Town of Stallings, it is intended that this ordinance be amended to:
  - (a.) To correct manifest error in the ordinance;
  - (b.) Because of changed or changing conditions in a particular neighborhood or community as a whole; and/or
  - (c.) To promote and forward the purposes of the adopted Stallings Land Use Plan
- 2) It is the further intent of this ordinance that if amended it will promote the general health, safety, and welfare of the citizens of Stallings.

#### **Engineering Review:**

Town engineering is in approval of the text amendment, with more impervious surface allowed, it requires more robust stormwater control measures:

The stormwater management system design for all developments must account for all impervious area that is proposed in accordance with Article 19 of the Town of Stallings Development Ordinance. The design and capacity of all Stormwater Control Measures are based on the size of the contributing watershed and the amount of impervious area. If a development wishes to increase their impervious area, from the site design perspective in accordance with Article 19, that can be allowed and will be accommodated by a corresponding increase in the capacity of the Stormwater Control Measures.

#### Staff Recommendation:

Staff recommends approval of the TX22.08.01 with the following changes for Article 9, Section 9.2-2(A)(7) to read:

"(7.) The maximum building coverage for the primary structure shall be thirty (30%) percent of the lot area; however, notwithstanding the foregoing, the maximum building coverage for the

primary structure shall be fifty (50%) percent of the lot area in subdivisions where occupancy is age-restricted targeted in part to persons over the age of fifty-five (55) years."



Date Filed:

Fee Paid:

Fee: \$500

**Applicant Information** 

## Applicant Name: Epcon Communities

## Address: 11020 David Taylor Drive, Ste 105, Charlotte, NC 28262

## Phone: 704-574-2226 jshamp@epconcommunities.com

Proposed Text Amendment - Include Article and Section Numbers

Stallings Development Ordinance, Article 9, Section 9.2-2(A)(7)

To delete the above referenced sub-section and replace it with the following:

"(7.) The maximum building coverage for the primary structure shall be thirty (30%) percent of the lot

area; however, notwithstanding the foregoing, the maximum building coverage for the primary structure

shall be fifty (50%) percent of the lot area in subdivisions where occupancy is age-restricted in part to

persons over the age of fifty-five (55) years."

Please include a statement addressing the following:

- 1) In order to maintain sound, stable and desirable development within the planning jurisdiction of the Town of Stallings, it is intended that this ordinance be amended to:
  - (a.) To correct manifest error in the ordinance;
  - (b.) Because of changed or changing conditions in a particular neighborhood or community as a whole; and/or
  - (c.) To promote and forward the purposes of the adopted Stallings Land Use Plan.
- 2) It is the further intent of this ordinance that if amended it will promote the general health, safety, and welfare of the citizens of Stallings.

Completed applications must be filed with the Planning Office no later than the first business day of the month in order to be placed on the Planning Board and Town Council agendas. For additional information or assistance, call the Town of Stallings Planning Office at (704) 821-8557.

Applicant Signature: An L

Date: 8/26/2022

www.stallingsnc.org

### **Statement regarding prosed Text Amendment:**

The Applicant is proposing the attached Text Amendment to promote and forward the purposes of the adopted Town of Stallings Land Use Plan by increasing the maximum building coverage for the primary structure to be fifty percent (50%) of the lot area in subdivision where in age-restricted subdivisions as older citizens of the Town prefer to live in residences with increased amnestied interiors with smaller exterior yards to reduce the burden of exterior lawn maintenance. The Land Use Plan should provide for the general health, safety and well-being of advanced aged citizens of the Town of Stallings which the applicant feels is achieved in part by the proposed text amendment relating to those age-restricted subdivisions.



## Statement of Consistency and Reasonableness

## ZONING AMENDMENT: TX22.008.01

REQUEST:Amend the Stallings Development Ordinance to replace Article 9, Section 9.2-<br/>2(A)(7) to read "(7.) The maximum building coverage for the primary structure<br/>shall be thirty (30%) percent of the lot area; however, notwithstanding the<br/>foregoing, the maximum building coverage for the primary structure shall be fifty<br/>(50%) percent of the lot area in subdivisions where occupancy is age-restricted in<br/>part to persons over the age of fifty-five (55) years."

**WHEREAS**, The Town of Stallings Town Council, hereafter referred to as the "Town Council", adopted the Stallings Comprehensive Land Use Plan on November 27, 2017; and

**WHEREAS**, the Town Council finds it necessary to adopt a new land development ordinance to maintain consistency with the Comprehensive Land Use Plan; and

**WHEREAS**, the Town Council finds it necessary to revise the Unified Development Ordinance to comply with state law found in NCGS § 160D.

**THEREFORE**, The Town Council hereby recommends that the proposed text amendment is consistent and reasonable with the Comprehensive Land Use Plan adopted on November 27, 2017, based on the goals and objectives set forth in the document of promoting quality development and consistency with all state-mandated land-use regulations established through NCGS § 160D. The Town Council recommends to **APPROVE** the proposed amendment and stated that the Town Council finds and determines that the text amendment is consistent and reasonable with the key guiding principles, goals, and objectives of the Comprehensive Land Use Plan for the following reasons:

1) The proposed amendment is consistent with the Comprehensive Land Use Plan and reasonable.

**Recommended** this the \_\_\_\_ day of \_\_\_\_\_, 2022.

Mayor

Attest:

Clerk

## CZ22.08.01 – East Coast Granite Conditional Rezoning





# Request CZ22.08.01

Zoning Request

 East Coast Granite of Charlotte is requesting a Conditional Zoning

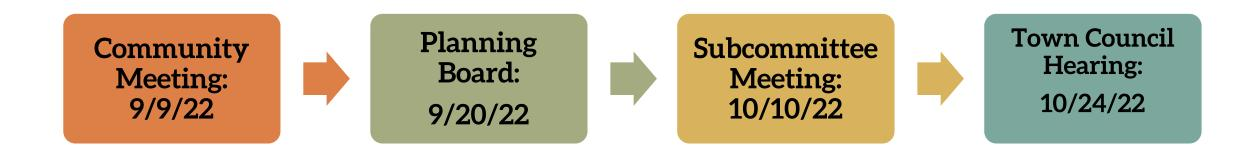
 US Highway 74 Commercial (CZ-C-74) for properties located at 13606 East Independence
 Blvd, parcels #07105006A and a portion of #07105006E, to
 expand the current granite manufacturing operations.















- This site has received two Conditional Zoning approvals involving granite sales and production.
- CZ17.08.01 Approved November 27, 2017
  - To allow granite countertop manufacturing production and showroom.
- CZ18.05.01 Approved July 9, 2018
  - Amendment to CZ17.08.01 to allow a 50'x 125' outdoor showroom.

# **Current Conditions**

Aerial:

Municipal:

Stallings (Pink) 6. Union County (No Color) Indian Trail (Blue)

# Street View



## Southwest Facing Independence



# Street View

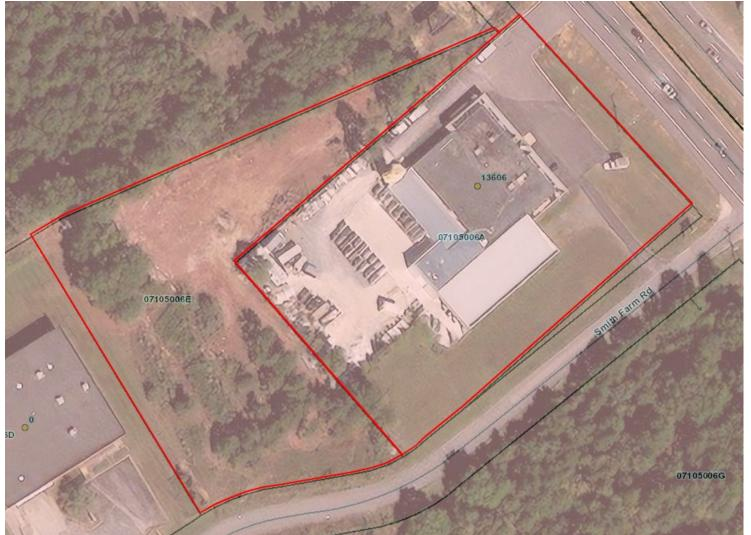


## Northeast Facing Smith Farm



# Project Area





# Project Area





# **Project Summary**



### Location:

• 13606 E. Independence Blvd & Smith Farm Rd

### Ownership:

• Kay Family Investments LLC

### Current Zoning:

• CZ and C-74

### Existing Use:

• Granite Sales and Vacant

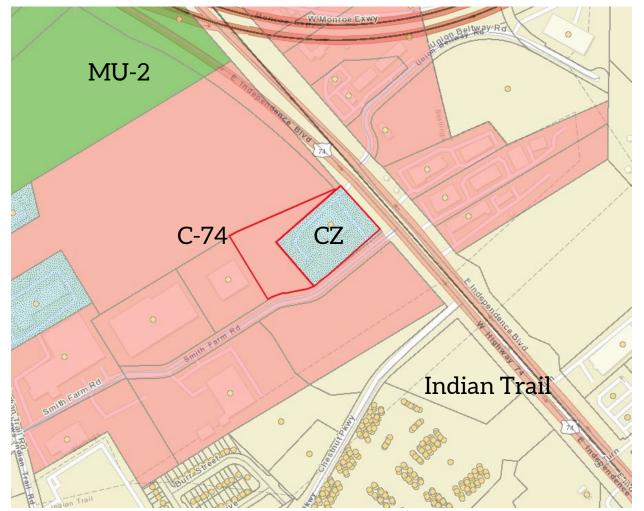
### Site/Project Size:

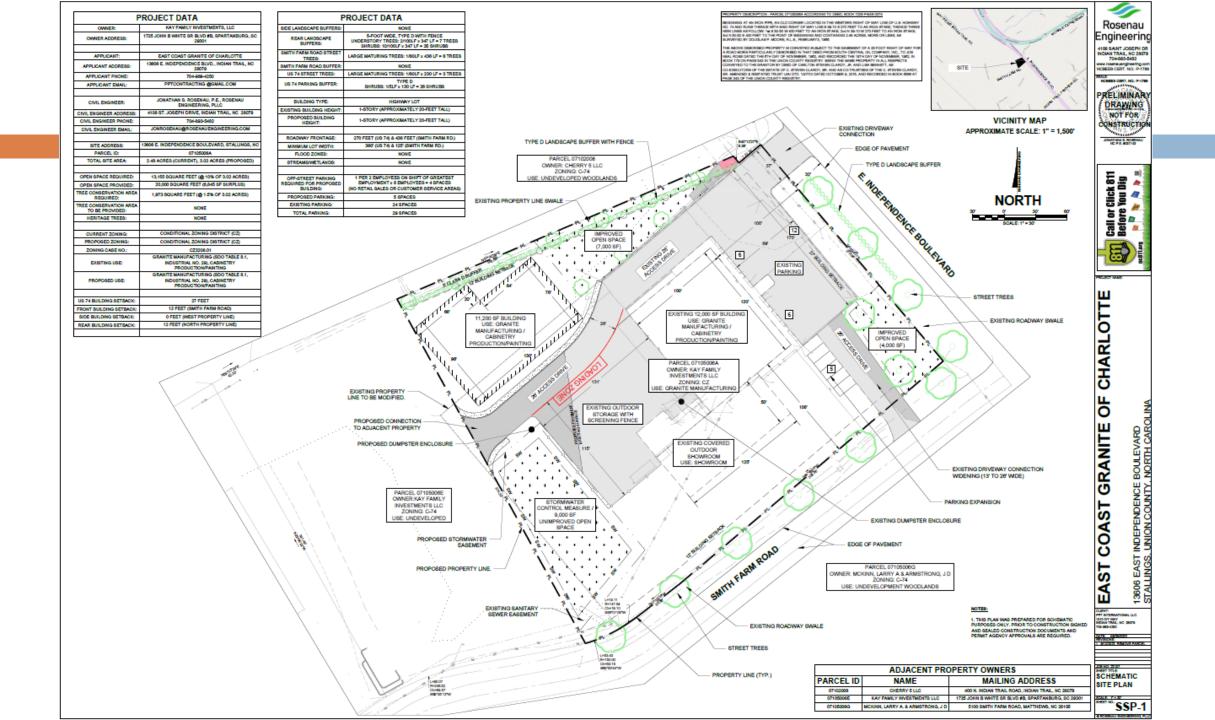
• 3 acres+-

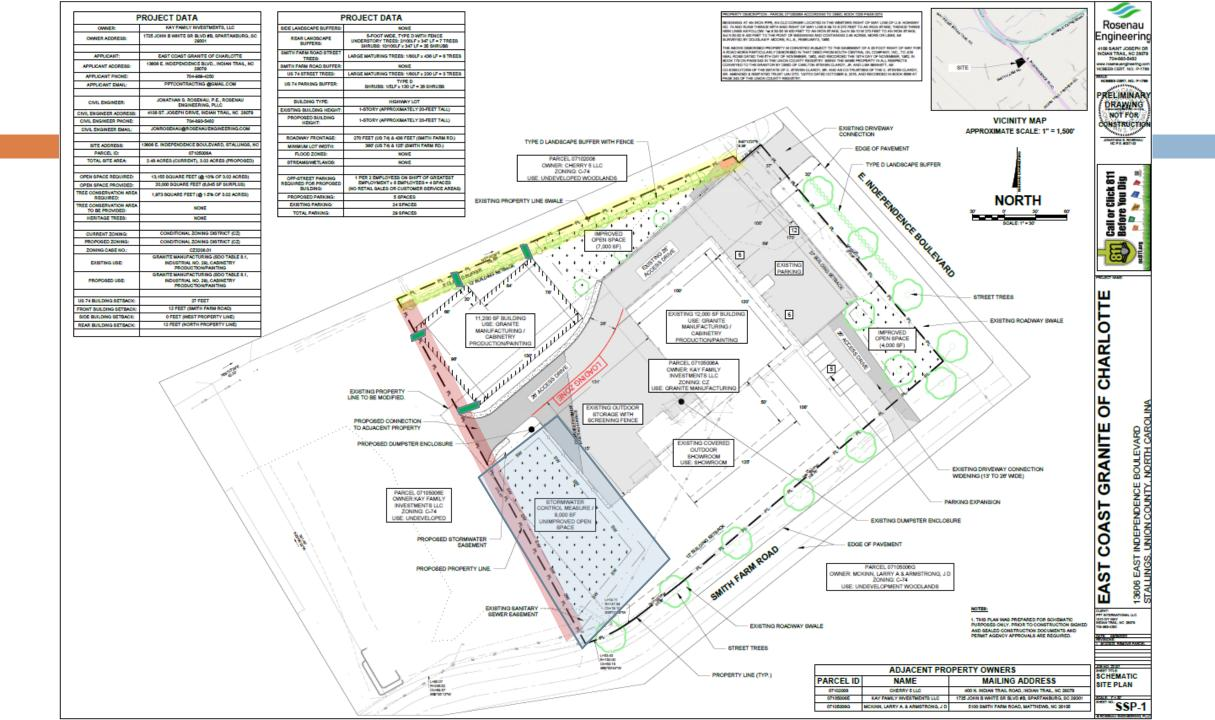
### Traffic Generation:

• N/A

### Current Zoning:

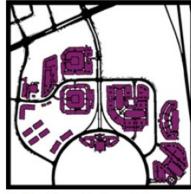






### Land Use & Adopted Policies





#### Suburban Office Center

Suburban office centers provide opportunities to concentrate employment. They include both large-scale isolated buildings with numerous employees as well as areas containing multiple office uses that support and serve one another. They are typically buffered from surrounding development by transitional uses or landscaped areas and are often located in close proximity to major highways or thoroughfares.



#### Primary Land Uses

- Multi-Tenant Professional Office
- Corporate Office
- Medical Office
- Call Center
- Research and Development



#### FORM & PARAMETERS

General Development Pattern Typical Lot Coverage **Residential Density** Non-Residential Intensity Prevailing Building Height Average Dwelling Unit Size Avg. Non-Resid. Building Size Transportation Choices Typical Block Length **Open Space Elements** Street Pattern Street Connectivity Parking Provisions Typical Street Cross Section

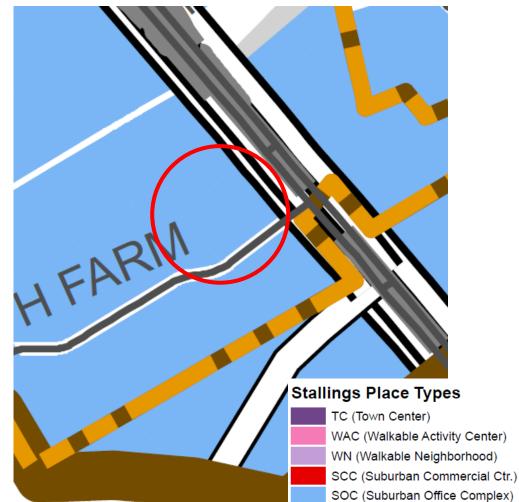
#### Secondary Land Uses

- Bank
- Copy and Printing Services •
- Restaurants
- Government Services
- Flex Space
- Natural Areas
- Stormwater Retention



Separate Uses 20 - 40%0.20 - 1.0 FAR 1 - 3 Stories 10.000 - 200.000 SF Auto 800 - 1,200 LF Pocket Parks/Landscape Buffers Curvilinear Low Surface Lot Suburban

#### Future Land Use Map



### Conditions

- 1. Street tree plantings and Type D buffer be installed within the right-of-way along the E. Independence Boulevard and Smith Farm Road property frontages. This will be installed in accordance with the Stallings Development Ordinance, Section 11.6-3.
- 2. Any dumpster located on the property will be screened using an opaque enclosure with gate and landscape material where appropriate in accordance with Stallings Development Ordinance, Section 11.6-2.
- 3. All outside storage areas (other than inside the outdoor showroom) will be in the rear of the existing building and will be screened using an opaque fence in accordance with Stallings Development Ordinance, Section 11.6-2.
- 4. All new ground and wall signage will be installed according to the Stallings Development Ordinance, Article 17.
- 5. The applicant or responsible party shall obtain all permits required through the Town and outside agencies in compliance with applicable regulations.
- 6. The applicant receives a Zoning Compliance Certificate from the Town before the use of any new buildings.
- 7. All materials contained in the outdoor showroom be kept in presentable conditions.
- 8. Any code violations present on site will be mitigated prior to the issuance of a zoning permit for the construction of any new buildings.
- 9. The property be kept in compliance with the code of ordinances as verified by Stallings code enforcement.
- 10. All listed uses for US Highway 74 Commercial (C-74) zoned properties in the Stallings Development Ordinance, Table of Uses (Table 8.1) will be authorized if in compliance with these zoning conditions and the Stallings Development Ordinance.
- 11. The existing granite manufacturing/cabinetry production, expansion of the existing granite manufacturing/cabinetry production building, and the construction of additional granite manufacturing/cabinetry production buildings are authorized, although not classified as a Listed Use in the Stallings Development Ordinance, Table of Uses (Table 8.1).
- 12. Buffers, landscaping, and tree protection will comply with the approved Site Plan.
- 13. The stormwater treatment and attenuation calculations will be based on the existing conditions having 72,400 square feet of built-upon area (total current built-upon area of Parcel 07105006A). The development will comply with conditions established in the Stallings Development Ordinance, Post-Construction Stormwater Management Ordinance, Article 19.
- 14. Granite manufacturing refers to the countertop production of marble, quartz, quartzite, slate, stone, soapstone, limestone, travertine, gemstone, and like materials. They will also be allowed to sell complimentary items to granite, such as tile and appliances.
- 15. (Replace Condition 13) The development will comply with conditions established in the Stallings Development Ordinance, Post-Construction Stormwater Management Ordinance, Article 19. The stormwater calculations should also include the BUA of the expansion building, the proposed connection to the adjacent property, any pedestrian walkways, and the driveway/parking expansion on the NW side entrance. The Town must approve stormwater calculations before any permits are approved. Regarding the stormwater control measure, there does not need to be a

# Staff Recommendation

Staff recommends approval of CZ22.08.01, with the addition of the proposed staff conditions.

The request is inconsistent but reasonable with the Future Land Use Plan. They are not changing their approved use.

# Vote and Statement of Consistency & Reasonableness



- \* Step 1.
  - Motion to <u>recommend Approval/Denial</u> for CZ22.08.01 (with conditions approved by both parties)
- ✤ Step 2.
  - With a statement of consistency that the proposal is <u>Consistent/Inconsistent</u> and <u>reasonable/not reasonable</u> with the Comprehensive Land Use Plan.
- Step 3. Reasoning.
  - Staff suggested reasoning:
    - This Conditional Rezoning is inconsistent but reasonable with the goals of the Town.



To: Town Council
From: Max Hsiang, Planning Director
Date: 10/24/2022
Re: CZ22.08.01 - Conditional Zoning Request for East Coast Granite

#### ✤ Request:

East Coast Granite of Charlotte is requesting a Conditional Zoning - US Highway 74 Commercial (CZ-C-74) for properties approximately 3 acres in size, located at 13606 East Independence Blvd, parcels #07105006A and a portion of #07105006E, to expand the current granite manufacturing operations.



#### ✤ History:

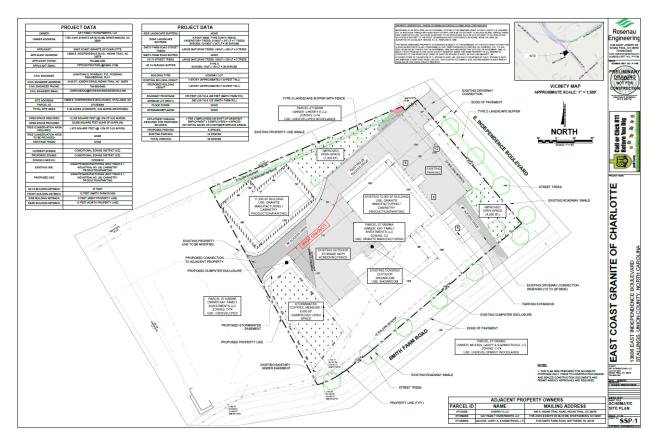
This site has received two Conditional Zoning approvals involving granite sales and production.

- CZ17.08.01 Approved November 27, 2017
  - To allow granite countertop manufacturing production and showroom.

- CZ18.05.01 Approved July 9, 2018
  - Amendment to CZ17.08.01 to allow a 50'x 125' outdoor showroom.
- Site Plan:

They are requesting conditional zoning to expand their current granite manufacturing/production, as seen in the site plan, with the addition of a new granite production building.

They are requesting alleviation from the CZ buffer requirements of a Type A 40' buffer on all sides. If they were to install the buffer, they likely would be unable to expand their facility.



#### Future Land Use:

The Land Use Plan shows the property as Suburban Office Complex (SOC).

• Suburban office centers provide opportunities to concentrate employment They include both large-scale isolate buildings with numerous employees as well as areas containing multiple office uses that support and serve one another. They are typically buffered from surrounding development by transitional uses or landscaped areas and are often located in close proximity to major highways or thoroughfares.

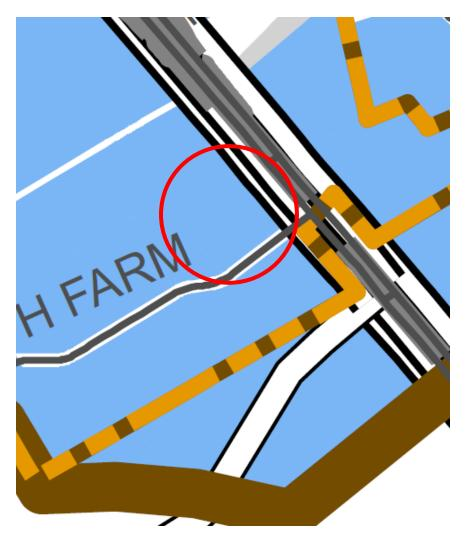
#### Primary Land Uses:

- Multi-Tenant Professional
- Office
- Corporate Office
- Medical Office

- Call Center
- Research and Development

Secondary Land Uses:

- Bank
- Copy and Printing Services
- Restaurants
- Government Services
- Flex Space
- Natural Areas
- Stormwater Retention



- Requested Conditions:
  - Street tree plantings and Type D buffer be installed within the right-of-way along the E. Independence Boulevard and Smith Farm Road property frontages. This will be installed in accordance with the Stallings Development Ordinance, Section 11.6-3.
  - 2. Any dumpster located on the property will be screened using an opaque enclosure with gate and landscape material where appropriate in accordance with Stallings Development Ordinance, Section 11.6-2.

- 3. All outside storage areas (other than inside the outdoor showroom) will be in the rear of the existing building and will be screened using an opaque fence in accordance with Stallings Development Ordinance, Section 11.6-2.
- 4. All new ground and wall signage will be installed according to the Stallings Development Ordinance, Article 17.
- 5. The applicant or responsible party shall obtain all permits required through the Town and outside agencies in compliance with applicable regulations.
- 6. The applicant receives a Zoning Compliance Certificate from the Town before use of any new buildings.
- 7. All materials contained in the outdoor showroom be kept in presentable conditions.
- 8. Any code violations present on site will be mitigated prior to the issuance of a zoning permit for construction of any new buildings.
- 9. The property be kept in compliance with the code of ordinances as verified by Stallings code enforcement.
- 10. All listed uses for US Highway 74 Commercial (C-74) zoned properties in the Stallings Development Ordinance, Table of Uses (Table 8.1) will be authorized if in compliance with these zoning conditions and the Stallings Development Ordinance.
- 11. The existing granite manufacturing/cabinetry production, expansion of the existing granite manufacturing/cabinetry production building and the construction of additional granite manufacturing/cabinetry production buildings are authorized although not classified as a Listed Use in the Stallings Development Ordinance, Table of Uses (Table 8.1).
- 12. Buffers, landscaping, and tree protection will comply with the approved Site Plan.
- 13. The stormwater treatment and attenuation calculations will be based on the existing conditions having 72,400-square feet of built-upon area (total current built upon area of Parcel 07105006A). Development will comply with conditions established in the Stallings Development Ordinance, Post-Construction Stormwater Management Ordinance, Article 19.

#### Staff Recommendation:

Staff recommends approval of CZ22.08.01, with the addition of the proposed staff conditions. The request is inconsistent but reasonable with the Future Land Use Plan. They are not changing their approved use.

Staff recommended conditions additions:

- Granite manufacturing refers to the countertop production of marble, quartz, quartzite, slate, stone, soapstone, limestone, travertine, gemstone, and like materials. They will also be allowed to sell complimentary items to granite, such as tile and appliances
- 2. (Replace Condition 13) The development will comply with conditions established in the Stallings Development Ordinance, Post-Construction Stormwater Management Ordinance, Article 19. The stormwater calculations should also include the BUA of the expansion building, the proposed connection to the adjacent property, any pedestrian walkways, and the driveway/parking expansion on the NW side entrance. The Town must approve stormwater calculations before any permits are approved. Regarding the stormwater control measure, there does not need to be a stormwater easement as the control measure will have to be maintained by the owner of parcel 07105006A with a yearly inspection report sent to the Town from a licensed engineer.



# Stallings



315 Stallings Road • Stallings, North Carolina 28104

### **Zoning Map Amendment/Rezoning Application**

Application # (Staff): <u>CZ.22.08.01</u>

meeting

Date Filed: <u>812912022</u> H<del>earing</del> Date: <u>919122</u> Planning Board Date: <u>9120122</u>

Town Council/Final Decision Date:

Zoning Map Amendment - Conventional		
Less than 2 acres	\$150.00	
2-10 acres	\$300.00	
Greater than 10 acres	\$900.00	
Zoning Map Amendment - Conditional Zoning		
Less than 2 acres	\$300.00	
2-10 acres	\$600.00	\$800.00
Greater than 10 acres	\$1200.00	
Conditional Use Permit Request	\$300.00	
Zoning Text Amendment - UDO	\$500.00	

#### To the Planning Board and Town Council of Stallings, NC:

I (we) the undersigned do hereby respectfully make application and request the Planning Board and Town Council to amend the zoning map of the Town of Stallings: In support of this application, the following facts are shown:

Current Zoning (Circle One)	SFR - 1 SFR - 2 SFR - 3 MU - 1	MU - 2	MFT	AG	ТС
et and a new layer	CIV (C-74) CP-485 VSR IND				
Proposed Zoning (Circle One)	SFR - 1 SFR - 2 SFR - 3 MU - 1	MU - 2	MFT	AG	ТС
	CIV C - 74 CP - 485 VSR IND	CZ			
Conditional District Zoning?	Yes No	Den St. Keller	י האמרי ד	n sanna Sanna	apte Park

Physical Property Address:

13606 East Independence Blvd, Indian Trail, NC 28079

**Description of Rezoning:** 

Classify both parcels as CZ and to allow granite manufacturing, cabinetry production/ painting and auto repair/painting shops.

Signature:

Pute: 8/21/2022

Telephone 704-821-8557 • Fax 704-821-6841 • www.stallingsnc.org

Tax Parcel Number(s) (PID Nu	ımber):	Total Acreage:	
07105006A and 07105006E		4.59	
Property Owner(s):		1	
Kay Family Investments LLC			
Owner's Address:			
1725 John B White SR Blvd # City: Spartanburg	B State: SC	Zip: 29301	
Contact Phone Number :		Property Owner Email Address:	
(864) 384-5611		eastcoast07@mail.ru	
Applicant Name if different t	han owner:	Applicant's Address:	
East Coast Granite of Charlotte		13606 East Indpendence Blvd	
East Coast Granite of Charlotte		Indian Trail, NC 28079	
Applicant Email Address :		Applicant's Phone Number:	
pptcontracting@gmail.com		(704) 989-4250	

#### MAP REQUIREMENTS

This application shall be accompanied by two (2) maps drawn to scale. Such maps shall be produced at 18' x 24". An electronic version of the map shall also be submitted. The maps shall contain the following information:

- The subject property plus such property as to show the location of the subject property with reference to the nearest street intersection, railroad, stream or other feature identifiable on the ground.
- All properties which abut the property.
- If the property is in a subdivision of record, a map of such portion of the subdivision that would relate to the subject property to the closest street intersection.
- A written metes and bounds description of the property or properties.
- The present and proposed zoning classification of the lot(s) in question.
- The property identification number(s) of the lot(s) in question as issued by the Union County Tax Department.
- Full schematic design/site plan as described in Article 10.10 of the Stallings Unified Development Ordinance (*only if the application is for a conditional district*).

#### MAP AMENDMENT REQUIRMENTS

If a straight rezoning (not a CD) is requested, then please leave the space below blank.

If a Conditional District (CD) is requested, you must list the specific sections of the Unified Development Ordinance from which you seek changes. You may list these on a separate sheet of paper.

• Whenever there is a zoning map amendment, the Town of Stallings is required to notify the owner of said parcel of land as shown on the county tax listing, and the owner of all parcels of land abutting that parcel of land as shown on the county tax listing. The required notice shall be mailed by first class mail at least 10 days but not more than 25 days prior to the date of the public hearing.

10 30 6.50 **PPT International LLC** Philipp P Yevchik 66-112/531 Date 8/29/2022 PAYtothe) Town of Stallings \$ 800.00 Eight Hundred and BB&T 0/100 Photo Safe Deposit<sup>#</sup> Ottais or ba Dollars FOR Revoning Application ECG . . . . . . . . ..... .....

· .



September 12, 2022

Mr. Max Hsiang Town of Stallings 315 Stallings Road Stallings, NC 28104 mhsiang@stallingsnc.org

#### RE: Conditional Zoning Amendment Request East Coast Granite of Charlotte, 13606 East Independence Blvd., Stallings, North Carolina

Dear Mr. Hsiang,

We would like to request the following conditional zoning amendment for the East Coast Granite of Charlotte property located at 13606 East Independence Boulevard (Parcel #07105006A).

As we have discussed, our intent is to expand the current granite manufacturing operations. We would like expand the current granite manufacturing operations as the business is growing.

The property is currently zoned Conditional Zoning District (CZ) and was previously US Highway 74 Commercial District (C-74). It is surrounded by properties zoned US Highway 74 Commercial District (C-74), most of which are currently undeveloped. We are requesting that the property line between Parcel 07105006A and 07105006E be adjusted. Both properties are owned by the Kay Family Trust. This property line adjustment will allow us to incorporate the odd triangular portion of Parcel 07105006E and utilize it for the proposed building addition. Once the conditions are approved, we will modify the property line, then submit construction documents for permit approval and finally provide final plats.

Our requested conditions are listed below. The only conditions which do not match the current ordinance are Numbers 11 and 12. Please note, the Stallings Development Ordinance references below refer to the current ordinance (Amended August 10, 2022), however future property development/redevelopment or change of use requests will need to comply with the ordinance current at the time of the approval request.

- 1. Street tree plantings and Type D buffer be installed within the right-of-way along the E. Independence Boulevard and Smith Farm Road property frontages. This will be installed in accordance with the Stallings Development Ordinance, Section 11.6-3.
- 2. Any dumpster located on the property will be screened using an opaque enclosure with gate and landscape material where appropriate in accordance with Stallings Development Ordinance, Section 11.6-2.
- 3. All outside storage areas (other than inside the outdoor showroom) will be in the rear of the existing building and will be screened using an opaque fence in accordance with Stallings Development Ordinance, Section 11.6-2.
- 4. All new ground and wall signage will be installed according to the Stallings Development Ordinance, Article 17.
- 5. The applicant or responsible party shall obtain all permits required through the Town and outside agencies in compliance with applicable regulations.

Conditional Zoning Amendment Request, East Coast Granite of Charlotte September 12, 2022 Page 2

- 6. The applicant receives a Zoning Compliance Certificate from the Town before use of any new buildings.
- 7. All materials contained in the outdoor showroom be kept in presentable conditions.
- 8. Any code violations present on site will be mitigated prior to the issuance of a zoning permit for construction of any new buildings.
- 9. The property be kept in compliance with the code of ordinances as verified by Stallings code enforcement.
- 10. All listed uses for US Highway 74 Commercial (C-74) zoned properties in the Stallings Development Ordinance, Table of Uses (Table 8.1) will be authorized if in compliance with these zoning conditions and the Stallings Development Ordinance.
- 11. The existing granite manufacturing/cabinetry production, expansion of the existing granite manufacturing/cabinetry production building and the construction of additional granite manufacturing/cabinetry production buildings are authorized although not classified as a Listed Use in the Stallings Development Ordinance, Table of Uses (Table 8.1).
- 12. Buffers, landscaping, and tree protection will comply with the approved Site Plan.
- 13. The stormwater treatment and attenuation calculations will be based on the existing conditions having 72,400-square feet of built-upon area (total current built upon area of Parcel 07105006A). Development will comply with conditions established in the Stallings Development Ordinance, Post-Construction Stormwater Management Ordinance, Article 19.

Thank you for your consideration. Please let us know if you have any questions, comments or need anything clarified.

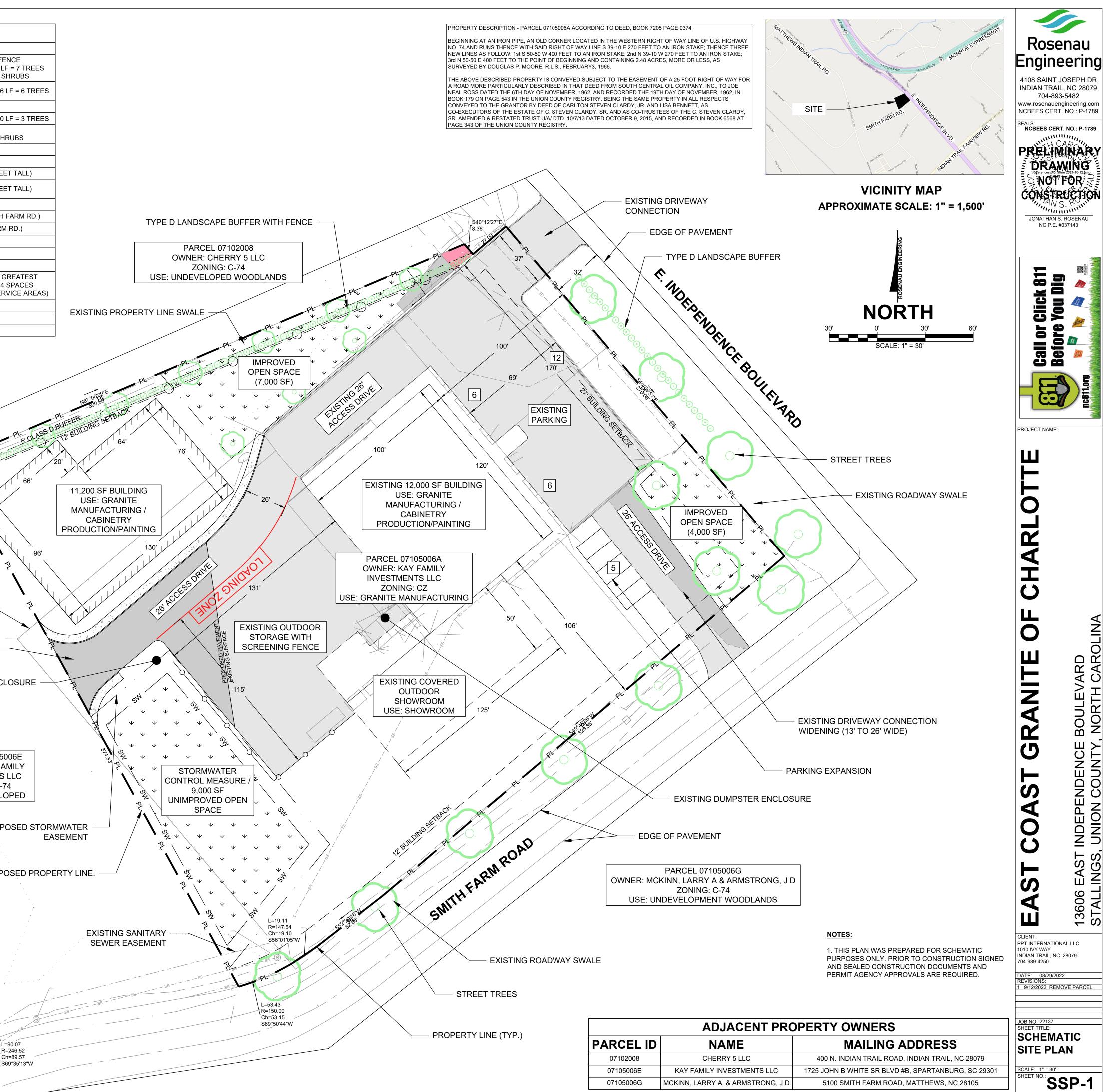
Sincerely,

#### **Rosenau Engineering**

Jonathan S. Rosenau, P.E. Managing Member & Civil Engineer



OWNER:	KAY FAMILY INVESTMENTS, LLC 1725 JOHN B WHITE SR BLVD #B, SPARTANBURG, SC	SIDE LANDSCAPE BUFFERS:	NONE 5-FOOT WIDE, TYPE D WITH FENCE
OWNER ADDRESS:	29301	REAR LANDSCAPE BUFFERS:	UNDERSTORY TREES: 2/100LF x 347 LF = 7 SHRUBS: 10/100LF x 347 LF = 35 SHRU
APPLICANT:	EAST COAST GRANITE OF CHARLOTTE	SMITH FARM ROAD STREET TREES:	LARGE MATURING TREES: 1/80LF x 436 LF =
APPLICANT ADDRESS:	13606 E. INDEPENDENCE BLVD., INDIAN TRAIL, NC 28079	SMITH FARM ROAD BUFFER:	NONE
APPLICANT PHONE:	704-989-4250	US 74 STREET TREES:	LARGE MATURING TREES: 1/80LF x 230 LF =
APPLICANT EMAIL:	PPTCONTRACTING @GMAIL.COM	US 74 PARKING BUFFER:	TYPE D SHRUBS: 1/5LF x 130 LF = 26 SHRUBS
CIVIL ENGINEER:	JONATHAN S. ROSENAU, P.E., ROSENAU ENGINEERING, PLLC	BUILDING TYPE:	HIGHWAY LOT
CIVIL ENGINEER ADDRESS:	4108 ST. JOSEPH DRIVE, INDIAN TRAIL, NC 28079	EXISTING BUILDING HEIGHT:	1-STORY (APPROXIMATELY 20-FEET TA
CIVIL ENGINEER PHONE:	704-893-5482	PROPOSED BUILDING HEIGHT:	1-STORY (APPROXIMATELY 20-FEET TA
CIVIL ENGINEER EMAIL:	JONROSENAU@ROSENAUENGINEERING.COM		
SITE ADDRESS:	13606 E. INDEPENDENCE BOULEVARD, STALLINGS, NC	ROADWAY FRONTAGE: MINIMUM LOT WIDTH:	270 FEET (US 74) & 436 FEET (SMITH FAR 360' (US 74) & 125' (SMITH FARM RD.
PARCEL ID:	07105006A	FLOOD ZONES:	NONE
TOTAL SITE AREA:	2.48 ACRES (CURRENT), 3.02 ACRES (PROPOSED)	STREAMS/WETLANDS:	NONE
OPEN SPACE REQUIRED:	13,155 SQUARE FEET (@ 10% OF 3.02 ACRES)	OFF-STREET PARKING	1 PER 2 EMPLOYEES ON SHIFT OF GREA
OPEN SPACE PROVIDED:	20,000 SQUARE FEET (6,845 SF SURPLUS)	REQUIRED FOR PROPOSED BUILDING:	EMPLOYMENT x 8 EMPLOYEES = 4 SPA (NO RETAIL SALES OR CUSTOMER SERVICE
REE CONSERVATION AREA REQUIRED:	1,973 SQUARE FEET (@ 1.5% OF 3.02 ACRES)	PROPOSED PARKING:	5 SPACES
	NONE	EXISTING PARKING:	24 SPACES
TO BE PROVIDED: HERITAGE TREES:	NONE	TOTAL PARKING:	29 SPACES
	CONDITIONAL ZONING DISTRICT (CZ)		
CURRENT ZONING: PROPOSED ZONING:	CONDITIONAL ZONING DISTRICT (CZ)		
ZONING CASE NO.:	CZ2208.01		
EXISTING USE:	GRANITE MANUFACTURING (SDO TABLE 8.1, INDUSTRIAL NO. 29), CABINETRY		
	PRODUCTION/PAINTING GRANITE MANUFACTURING (SDO TABLE 8.1,		
PROPOSED USE:	INDUSTRIAL NO. 29), CABINETRY PRODUCTION/PAINTING		Pt
			PE CECE
US 74 BUILDING SETBACK: FRONT BUILDING SETBACK:	27 FEET 12 FEET (SMITH FARM ROAD)		
SIDE BUILDING SETBACK:	0 FEET (WEST PROPERTY LINE)		2
REAR BUILDING SETBACK:	12 FEET (NORTH PROPERTY LINE)		
	N59°25'29"E		
	POH		LINE TO BE MODIFIED.
			PROPOSED CONNECTION
			PROPOSED DUMPSTER ENCLOS
			PARCEL 07105006E OWNER:KAY FAMIL INVESTMENTS LLC ZONING: C-74 USE: UNDEVELOPE
		N29° 08'22 08'22 122	PROPOSE
			PROPOSE



© ROSENAU ENGINEERING, PLLC



### Statement of Consistency and Reasonableness

#### ZONING AMENDMENT: CZ22.08.01

REQUEST:East Coast Granite of Charlotte is requesting a Conditional Zoning - US Highway<br/>74 Commercial (CZ-C-74) for properties approximately 3 acres in size, located at<br/>13606 East Independence Blvd, parcels #07105006A and a portion of<br/>#07105006E, to expand the current granite manufacturing operations.

**WHEREAS**, The Town of Stallings Town Council, hereafter referred to as the "Town Council", adopted the Stallings Comprehensive Land Use Plan on November 27, 2017; and

**WHEREAS**, the Town Council finds it necessary to adopt a new land development ordinance to maintain consistency with the Comprehensive Land Use Plan; and

**WHEREAS**, the Town Council finds it necessary to revise the Unified Development Ordinance to comply with state law found in NCGS § 160D.

WHEREAS, the Town Council finds it necessary to consider the Planning Board's recommendations.

**THEREFORE**, The Town Council hereby votes that the proposed conditional zoning amendment is inconsistent and reasonable with the Comprehensive Land Use Plan adopted on November 27, 2017 based on the goals and objectives set forth in the document of promoting quality development and consistency with all state-mandated land use regulations established through NCGS § 160D. The Town Council **APPROVES** the proposed amendment and stated that the Town Council finds and determines that the conditional zoning amendment is inconsistent and reasonable with the key guiding principles, goals, and objectives of the Comprehensive Land Use Plan for the following reasons:

1. This Conditional Rezoning is not changing the use of the property; it is inconsistent but reasonable with the goals of the Town.

Mayor

**Adopted** this the \_\_\_\_ day of \_\_\_\_\_, 2022.

Attest:

Town Clerk

### 2022-2023 Fiscal Year Fee Schedule





### **Current Fee Schedule**

PLANNING LAN & ZONING TOWN of STALLINGS	D DEVELOPMENT FEES	Stallings, NC 28 704-821-8 Fax 704-821-6
		F8X 704-021-0
Residential Plan Review		
Concept Plan Review	\$500.00	
Major Subdivision Preliminary Rev	view	
0 to 10 acres	\$2,000.00 plus \$350.00 for each acre or p	portion thereof
10+ acres	\$2,500.00 plus \$350.00 for each acre or p	portion thereof
Minor Subdivision Review		
Up to 5 lots created	\$50 for first lot plus \$100.00 for each additional lot	
Final Subdivision Plat Review		
Per Map	\$275.00 plus \$50 per lot	
Revisions		
Minor (5 lots or less)	\$250.00	
Major (more than 5 lots)	\$500.00	
Excessive	1/3 of total review cost	
Storm Water Review Fees		
Surcharge per on site detention facility	\$500.00	
Appeal of PCSWO	\$100.00	

Commercial, Industrial or Non-Residential Plan Review		
New Construction		
0 to 10 acres	\$2,000.00 plus \$350.00 for each acre or portion thereof	
10+ acres	\$2,500.00 plus \$350.00 for each acre or portion thereof	
Expansion		
Less than 1 acre only	\$500.00	
Revisions		
Minor	\$200.00	
Major	\$500.00	
Excessive	1/3 of total review fee	

Zoning Fees	
Board of Adjustment Reque	st
Appeal Request	\$500.00 (legal fees that exceed \$1,500 will be charged to the applicant to cover cost to the Town)
Variance Request	
Residential	\$300.00
Non-Residential	\$350.00
	www.etallingenc.org

PLANNING So ZONING TOWN & STALLINGS	LAND DEVELOPMENT FEES	315 Stallings Ro Stallings, NC 281 704-821-85 Fax 704-821-68
Planning Board Reque	st	
Zoning Map Amendm	ent - Conventional	
Less than 2 acres	\$200.00	
2-10 acres	\$400.00	
Greater than 10 acre	s \$1,000.00	
Zoning Map Amendm	ent – Conditional Zoning	
Less than 2 acres	\$400.00	
2-10 acres	\$800.00	
Greater than 10 acre	s \$1,600.00	
Special Use Permit Rec	quest \$300.00	
Zoning Text Amendm	ent - SDO \$500.00	
Administrative Reques	t	
Zoning Permit		
New Construction	\$75.00	
Accessory Structure Interior Upfit	Additions, \$50.00	
Use Permit	\$50.00	
Temporary Use Pern	nit \$50.00	
Permanent Sign Per	mit \$50.00	
Temporary Sign Peri	mit \$15.00	
Certificate of Zoning C	Compliance	
Residential – New Co	onstruction \$100.00	
Residential – Access Structures/Addition		
Commercial	\$150.00	
Letter of Zoning Comp	pliance \$50.00	
Miscellaneous Fees		
Development Agreem	ent Fee \$8,500.00	
Demolition Permit	\$50.00	
Traffic Impact Analys	is Defined Per TIA Ordinance (SDO Article 7	)
Annexation Fee (Volu	ntary) \$300.00	
Driveway Permit	\$100.00	
Chicken Permit	\$25.00	



PLANNING & ZONING

315 Stallings Road Stallings, NC 28104 704-821-8557 Fax 704-821-6841

Comming of LIDO	\$50.00	
Copying of UDO	\$50.00	
Maps (color)		
A Size (8.5 X 11)	\$1.00	
B Size (11 x 17)	\$5.00	
C Size (17 x 22)	\$10.00	
D Size (22 x 34)	\$15.00	
E Size (34 x 44)	\$20.00	
Custom Maps	\$35.00 per hour rounded to ¼ hour	
Copies	\$0.10 per page	
Audio CD of Meeting	\$1.00	
Returned Check Fee	\$25.00	

LAND DEVELOPMENT

FEES

## **Revised Fee Schedule**

	LAND DEVELOPMENT	315 Stallings Road Stallings, NC 28104
BLANNING & ZONING TOWN of STALLENCS	FEES	704-821-8557 Fax 704-821-6841

Residential	
Concept Plan & Minor & Major Site	\$500.00
Development Plan Review	
Major & Minor Subdivision & Construction	on Document Preliminary Review
0 to 10 acres	\$2000.00 plus \$350.00 for each acre or portion
	thereof
10+ acres	\$2500.00 plus \$350.00 for each acre or portion
	thereof
Minor Subdivision Review	
Up to 5 lots created	\$100 for first lot plus \$125.00 for each additiona
-	lot
Final Subdivision Plat Review	
Per Map	\$275.00 plus \$50 per lot or unit
Revisions	
Minor (5 lots or less)	\$250.00
Major (more than 5 lots)	\$500.00
Excessive	1/3 of total review cost
Storm Water Review Fees	
Surcharge per on site detention facility	\$500.00
Appeal of PCSWO	\$100.00

Commercial, Industrial or Non-Reside	ntial Plan Review
Concept Plan & Major Site Development	\$500.00
Plan Review	
Concept Plan Minor Site Development	\$250.00
Plan Review	
New Construction	
0 to 10 acres	\$2000.00 plus \$350.00 for each acre or portion thereof
10+ acres	\$2500.00 plus \$350.00 for each acre or portion thereof
Expansion	
Less than 1 acre only	\$500.00
Revisions	
Minor	\$200.00
Major	\$500.00
Excessive	\$1/3 of total review fee

PLANNING	DEVELOPMENT Stallings, N 704-8	
& ZONING	FEES Fax 704-8	
TOWN of STALLINGS	Fax 704-6	
7		
Zoning Fees		
Board of Adjustment Request		
Appeal Request	\$500.00 ( <del>legal fees that exceed \$1500 will be</del>	
	charged to the applicant to cover cost to the	
Mariana Barnat	Town)	
Variance Request Residential	\$300.00	
Non-Residential	\$350.00	
Planning Board & Town Council Requ		
Zoning Map Amendment - Conventior		
Less than 2 acres	\$200.00	
2-10 acres	\$200.00	
Greater than 10 acres	\$100.00	
Zoning Map Amendment - Conditiona		
Zoning	1	
Less than 2 acres	\$400.00	
2-10 acres	\$800.00	
Greater than 10 acres	\$1600.00	
Special Use Permit Request	\$300.00	
Zoning Text Amendment - UDO	\$500.00	
Vested Rights Zoning Permit	\$150, Minor Subdivision, \$300, Major	
Vesteu regins zornig rernit	Subdivision	
Administrative Request		
Zoning Permit		
New Construction	\$100.00	
Accessory Structure, Additions, Interi	or \$50.00	
Upfit		
Use Permit	\$50.00	
Certificate of Zoning Compliance		
Residential – New Construction	\$125.00	
Residential – Accessory	\$50.00	
Structures/Additions		
Commercial	\$150.00	
Letter of Zoning Compliance	\$50.00	
Sign Permit		
Permanent	\$50.00	
Temporary Sign Permit	\$25.00	
Temporary Use Permit	\$50.00	
Miscellaneous Fees		
Development Agreement Fee	\$8500.00	
Floodplain Development & Certificatio	n \$75.00	
Permit		



PLANNING & ZONING

LAND DEVELOPMENT			
FEES			

315 Stallings Road Stallings, NC 28104 704-821-8557 Fax 704-821-6841

Annexation Fee (Voluntary)	\$300.00	
Driveway Permit	\$100.00	
Chicken Permit	\$25.00	
Tree Disturbance Permit	\$25.00	
Special Events & Temporary Structures Permit	\$25.00	
Ordinance/Maps/Copies		
Copying of UDO	\$150.00	
Maps (color)		
A Size (8.5 X 11)	\$1.00	
B Size (11 x 17)	\$5.00	
C Size (17 x 22)	\$10.00	
D Size (22 x 34)	\$15.00	
E Size (34 x 44)	\$20.00	
Custom Maps	\$35.00 per hour rounded to ¼ hour	
Copies	\$.10 per page	
Audio CD of Meeting	\$1.00	
Returned Check Fee	\$25.00	



# **Revised Fees**



- □ Final Subdivision Plat Review, per unit
- Commercial, Industrial or Non-Residential Plan Review Concept Plan & Major Site Development Review
- Commercial, Industrial or Non-Residential Plan Review Concept Plan & Minor Site Development Review
- Minor Subdivision Review
- Vested Rights Zoning Permit
- Floodplain Development & Certification Permit
- Tree Disturbance Permit
- Special Events & Temporary Structure Permit
- Copying of UDO
- New Construction
- Certificate of Zoning Compliance Residential New Construction
- Temporary Sign Permit

# **Revised Fees**



Stallings	Old Cost	Updated or New Cost
Final Subdivision Plat Review		
Per Map	\$275 plus \$50 per lot	\$275 plus \$50 per lot or <u>unit</u>
Commercial, Industrial or Non-Residential Plan Review		
Concept Plan & Major Site Development Plan Review	None	\$500
Concept Plan Minor Site Development Plan Review	None	\$250
Minor Subdivision Review	\$50 For the first lot plus \$100 for each additional lot	\$100 For the first lot plus \$125 for each additional lot or unit
Vested Rights Zoning Permit	None	\$150, Minor Subdivision, \$300, Major Subdivision
Floodplain Development & Certification Permit	None	\$75
Tree Disturbance Permit	None	\$25
Special Events & Temporary Structures Permit	None	\$25
Copying of UDO	\$50	\$150
New Construction	\$75	\$100
Certificate of Zoning Compliance - Residential, New Construction	\$100	\$125
Temporary Sign Permit	\$15	\$25

# Staff Recommendations



- Planning Staff recommend approval of the 2022-2023 Fiscal Year Fee Schedule Update.
- Both the Towns' Accounting Technician & Deputy Town Clerk, and Finance Director, recommend approval of the 2022-2023 Fiscal Year Fee Schedule Update.

# Vote



- 1) Approval of the request as presented.
- 2) Defer the request to \_\_\_\_\_.
- 3) Denial of the request as submitted.